# **Phoenix**

A 3U CubeSat to Study Urban Heat Islands



Sarah Rogers - Project Manager NASA Space Grant Symposium April 14, 2018

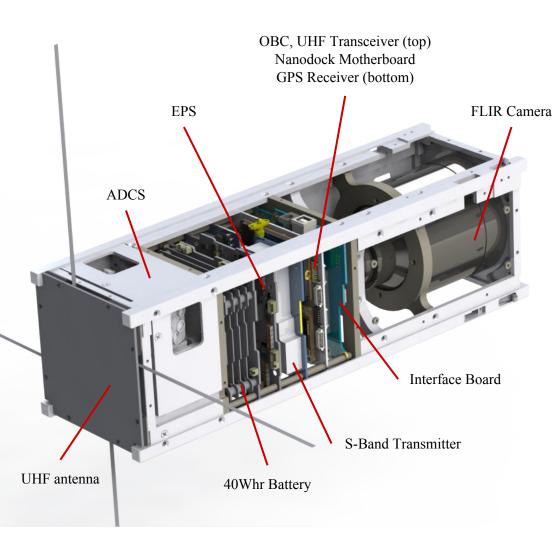
### Phoenix Overview

- Undergraduate-led 3U CubeSat to study Urban Heat Islands through infrared imaging
  - Student Flight Research Opportunity funded through the NASA USIP program and NASA Space Grant
    - Program start: April 2016
  - First fully undergraduate student-led effort to build a CubeSat at ASU
- Mission Objectives
  - Phoenix is an educational mission, where our primary goal is to develop a functioning CubeSat, capable of imaging the Earth in the IR
  - Phoenix will study how city composition, using Local Climate Zones, affects the surface urban heat island signature in various U.S. cities
- Projected launch date: Nov. 8 2018
  - Target Delivery Date: September 3, 2018
  - Launch integrator: Nanoracks
  - Launch facility: Wallops, VA
  - Launched from the ISS orbit: 400 km altitude, 51.6° inclination
  - **Operational timeline:** 2 years
- Currently in CDR phase
  - Focus is centered on software development & component level testing









### Satellite Overview

#### Payload, Tau 2 640 IR Camera:

- <u>Pixel Resolution:</u> 640 x 512 (Pixel size: 17µm)
- <u>Image Resolution:</u> 68 m/pixel (best), 110 m/pixel (worst)
- *Field of View:* 6.2° x 5° (43.5 x 35 km ground footprint)
- <u>Thermal Resolution:</u> < 50mK
- <u>Spectral Band:</u> 7.5μm-13.5μm (non filtered)

#### **Attitude Control:**

- <u>Attitude Control:</u> (3) Reaction Wheels, (3) Magnetorquers
- <u>Position Monitoring:</u> Sun Sensors, IR Earth Limb Sensors
- *Pointing Accuracy:* 0.5° (during imaging)

#### **Communications:**

- <u>Science Downlink:</u> S Amateur Bands (2402.5 MHz)
- <u>Command Uplink:</u> UHF Amateur Bands (437.35 MHz)
- <u>Clock & Position Monitoring:</u> OEM615 GPS Receiver

#### Power

- 40 Whr Battery
- EPS for power distribution

#### **Cabling & Data Interfaces**

• Interface board used for cable routing and data storage

# **Concept of Operations**

#### **Event A: Idle Mode**

- Housekeeping data collection, health beacons, UHF command uplink
- **Duration:** Default mode
- Orientation: on-Nadir pointing, sun favoring

#### **Event B: Science Mode**

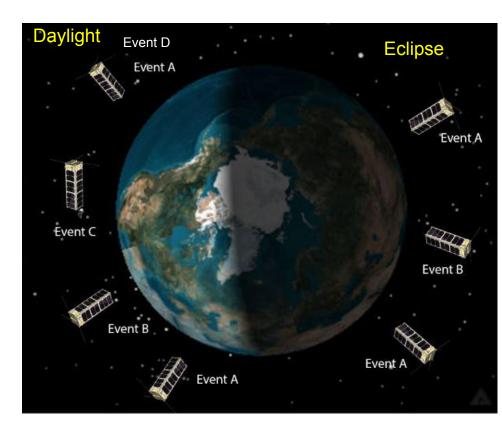
- Images are taken of target US cities
- **Duration**: 15 min (max)
- Nadir pointing, sun favoring

#### **Event C: S-Band Transmission Mode**

- Occurs 3x/week, only during the day (need sun sensors)
- **Duration:** 5 min (typ)
- Satellite is parallel to the earth, sun favoring with tracking to the ASU ground station

#### **Event D: Safe Mode**

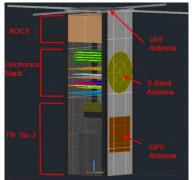
- Lowest amount of power is consumed only components required for survival are on until otherwise commanded by mission operators
- Orientation: Nadir



### How we Break Down

- ADCS
  - Gain tuning & verification
  - Pointing accuracy & stability analyses
- Comms
  - Integrates ground station/satellite hardware verifies link budget
- EPS
  - Power budget & EPS management
  - Interface board
- Mission Ops
  - Schedule planning (NAIF & JMars)
  - Telemetry management (COSMOS)
- Payload
  - Determines how the payload operates and how it affects the science objective
- Software
  - software/hardware integration
  - 0

- Structures
  - Develops satellite chassis & mounting brackets
- Systems/Management
  - Schedule, project management, environmental testing
  - Fills in the gaps
- Thermal
  - Thermal modeling in thermal desktop
  - Model verification





### How Do You Get to Launch Readiness?

- Define: What are your minimum functionality requirements, and how do you complete those?
  o For Phoenix: We will have a CubeSat which can point, take a picture of the earth, and downlink it
- Organize minimum, ideal, and "nice to haves"
  - Then, build up from the base requirements
- Flow your tests from your requirements
- Prioritize, prioritize, prioritize



## Lessons Learned from Development

- Setting a Schedule
  - Outline your larger milestones first & work backward, flow these from your requirements
  - Define weekly deliverables which add to the milestone
- Working Toward a Goal
  - Task tracking & progress must be transparent to everyone
  - Define hard, clear deliverables
- Integrating Everything Together
  - Start prototyping as early as possible, stay on top of your resources
  - Consider: is it more efficient to learn by doing?
  - Focus on piecewise software/hardware integration
- Know and organize your resources


## Acknowledgements

### **Industry Partners**

- NASA Wallops/Goddard (USIP)
- Jack Lightholder (JPL)
- Belinda Shreckengost (JPL)
- Travis Imken (JPL)
- Conor Brown, Henry Martin, Tristan Prejean, Nathan Daniels (Nanoracks Integration Team)
- Brackett Aircraft Company
- EagleSat II Team (ERAU)

### ASU Affiliate

- ASU NASA Space Grant special thanks to Dr. Tom Sharp & Desiree Crawl!
- Dr. Judd Bowman
- Dr. Daniel Jacobs
- Dr. Paul Scowen
- Ernest Cisneros
- Dr. Mark Miner
- Andrew Ryan





Those above have helped the team with what has been an amazing journey, and we could not be more grateful